WEST SUSSEX COUNTY COUNCIL

((CHICHESTER DISTRICT)

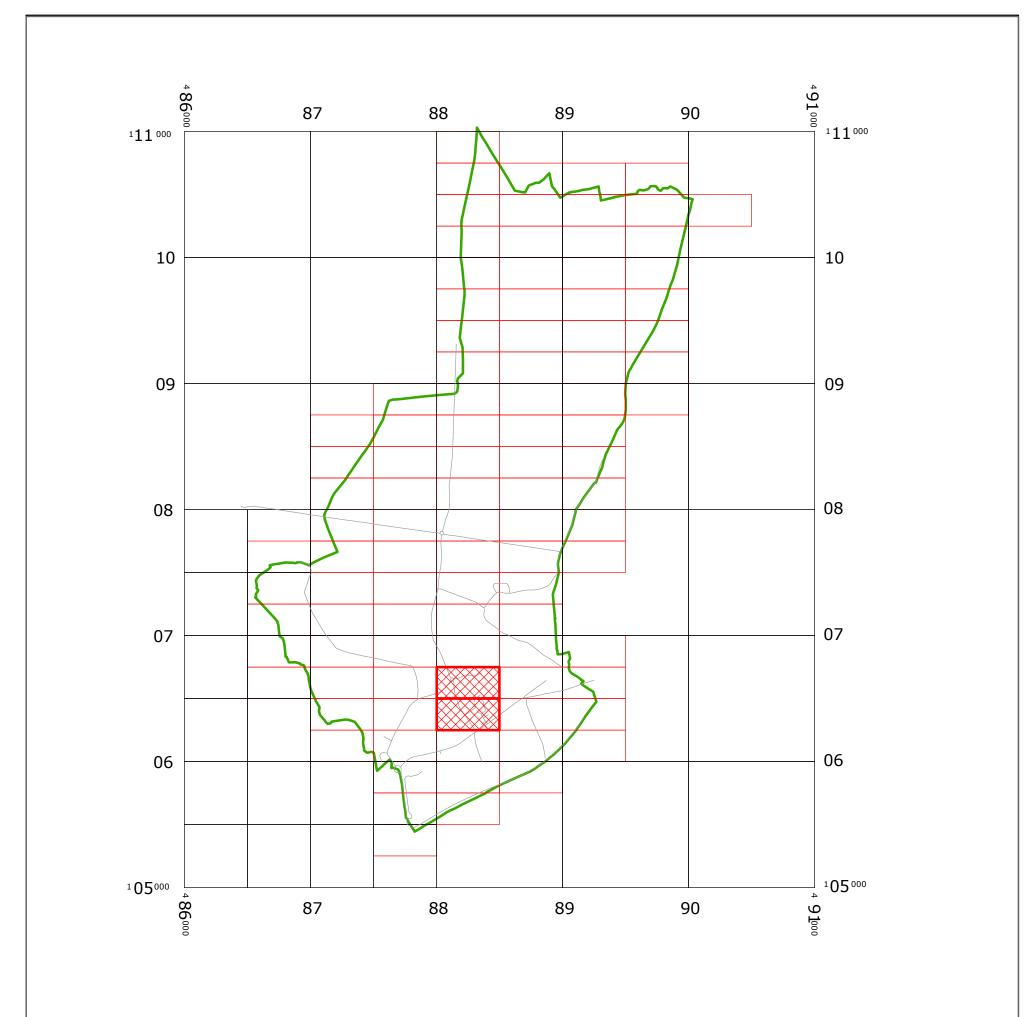
(PARKING PLACES AND TRAFFIC REGULATION)

(CONSOLIDATION) ORDER 2010)

(CLAYPIT LANE AMENDMENT) ORDER 2014



WESTHAMPNETT: LOCATION OF WAITING RESTRICTIONS



KEY:	
	OS TILE GRID
	PARKING TILE GRID
	LOCATION OF WAITING RESTRICTIONS
	PARISH BOUNDARY
	ROAD NETWORK



West Sussex County Council Infrastructure The Grange **Tower Street** Chichester

West Sussex

PO19 1RH

WEST SUSSEX COUNTY COUNCIL ((CHICHESTER DISTRICT) (PARKING PLACES AND TRAFFIC REGULATION) (CONSOLIDATION) ORDER 2010) (CLAYPIT LANE AMENDMENT) ORDER 2014

LOCATION OF WAITING RESTRICTIONS

SCALE: 1:30,000 ACTIVE: 19/05/2014

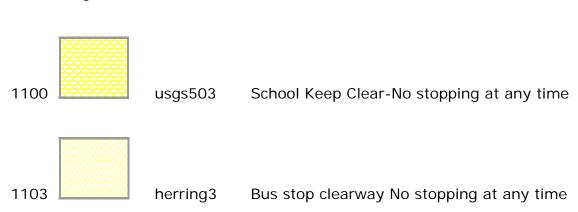
Key for Waiting Restrictions

All areas over which the provision of the orders apply are defined by the shaded areas as shown on the following plans plus a contiguous area not indicated on the plans of verge and/or footway between the carriageway edge and the highway boundary. The plans in this schedule are based upon grid references of the Ordnance Survey National Grid defined by the OSGB 36 triangulation.

Prohibition of waiting at any time



Clearways



WEST SUSSEX COUNTY COUNCIL ((CHICHESTER DISTRICT) (PARKING PLACES & TRAFFIC REGULATION) (CONSOLIDATION) ORDER 2010) (CLAYPIT LANE AMENDMENT) ORDER 2014

West Sussex County Council in exercise of their powers under Sections 1 (1) 2 (1) and (2), 4 (2), 45, 46, 49 and 53 and Part IV of Schedule 9 of the Road Traffic Regulation Act 1984 "the Act" as amended and of all other enabling powers and after consultation with the chief officer of police in accordance with Part III of Schedule 9 to the Act hereby make the following Order:-

- 1. This Order shall come into operation on the 19th day of May 2014 and may be cited as "West Sussex County Council ((Chichester District) (Parking Places and Traffic Regulation) (Consolidation) Order 2010) (Claypit Lane Amendment) Order 2014."
- 2. The "West Sussex County Council (Chichester District) (Parking Places and Traffic Regulation) (Consolidation) Order 2010" is hereby amended by the deletion from it of the plan in the First Schedule to this Order and, the substitution of the plan attached in the Second Schedule to this Order and, the insertion of the plan attached in the Third Schedule to this Order.

FIRST SCHEDULE Plan to be deleted

SU8806SWN (Sheet Issue No. 1)

SECOND SCHEDULE
Plan to be substituted
(as attached)

SU8006SWN (Sheet Issue No. 2)

THIRD SCHEDULE
Plan to be inserted
(as attached)

SU8806NWS (Sheet Issue No. 1)

The COMMON SEAL of WEST SUSSEX COUNTY COUNCIL was hereto affixed

the THIRTEENTH in the presence of

day of MAY

)) (L.S.)

Authorised Signatory

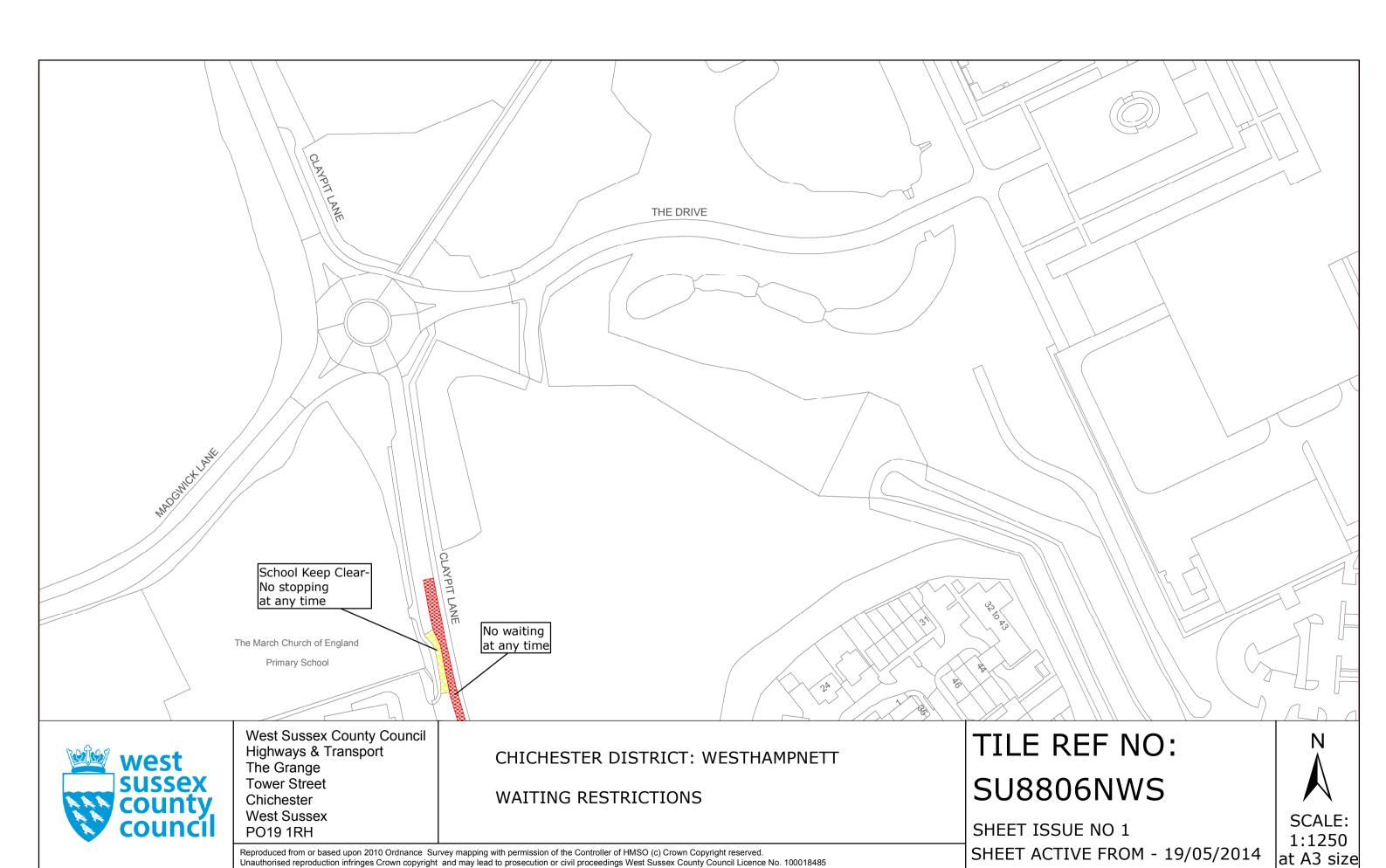
HEREBY CERTIFY THIS TO BE A TRUE COPY OF THE ORIGINAL DOCUMENT

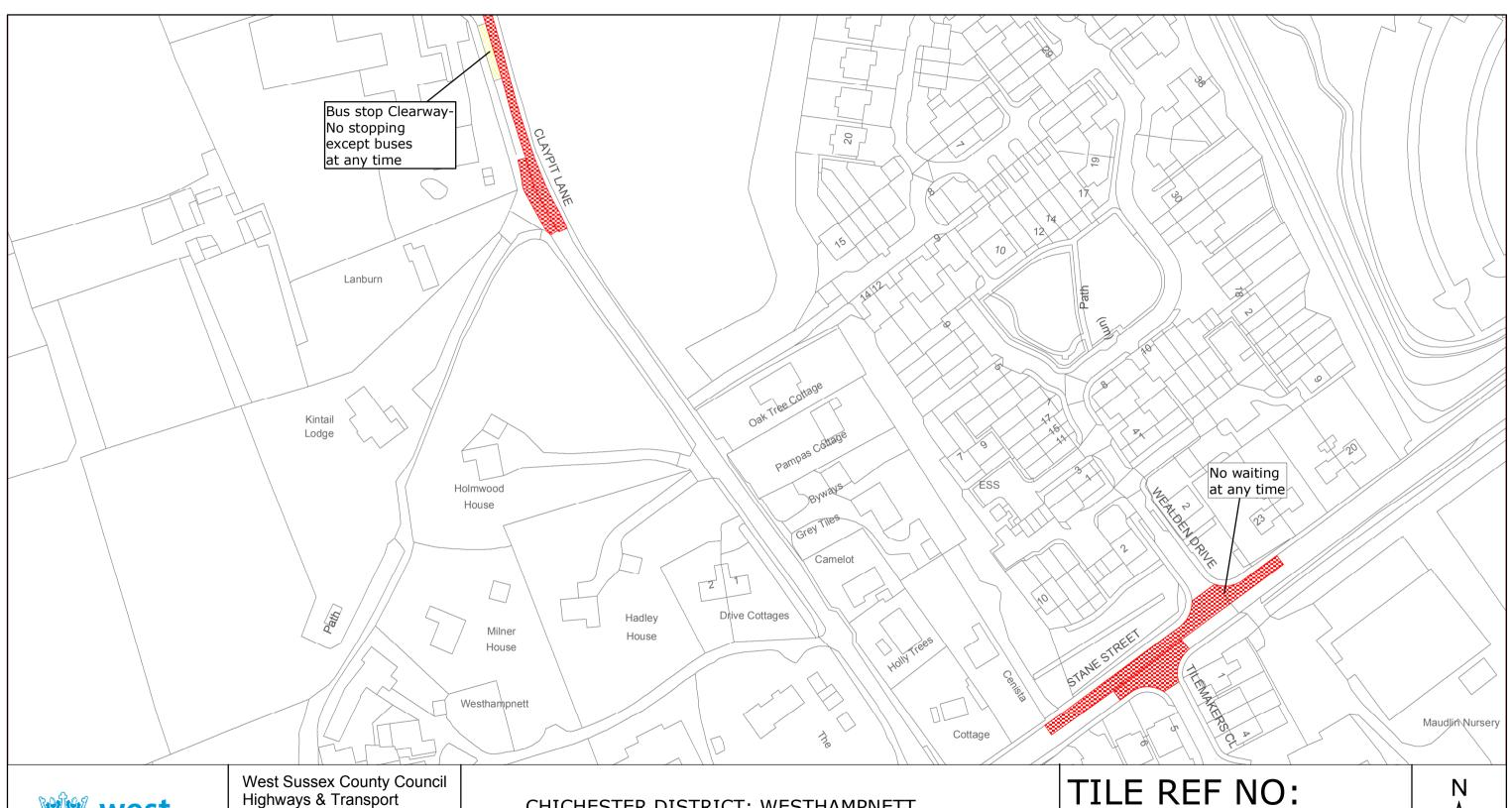
Authorised Officer

WEST SUSSEX COUNTY COUNCIL

1/3/5/7E,

offor DELEGATED AUTHORITY







West Sussex County Council Highways & Transport The Grange Tower Street Chichester West Sussex PO19 1RH

CHICHESTER DISTRICT: WESTHAMPNETT

WAITING RESTRICTIONS

SU8806SWN SHEET ISSUE NO 2 SHEET ACTIVE FROM - 19/05/2014

SCALE: 1:1250 at A3 size

Reproduced from or based upon 2010 Ordnance Survey mapping with permission of the Controller of HMSO (c) Crown Copyright reserved. Unauthorised reproduction infringes Crown copyright and may lead to prosecution or civil proceedings West Sussex County Council Licence No. 100018485